

G OPEN ACCESS

Citation: Meng RL, Chow-Fraser P (2023) Don't worry, be happy: Habitat selection of Blanding's Turtles (*Emydoidea blandingii*) living in a reference condition in Georgian Bay. PLoS ONE 18(12): e0295067. https://doi.org/10.1371/journal.pone.0295067

Editor: Vitor Hugo Rodrigues Paiva, MARE – Marine and Environmental Sciences Centre, PORTUGAL

Received: April 19, 2023

Accepted: November 14, 2023

Published: December 13, 2023

Copyright: © 2023 Meng, Chow-Fraser. This is an open access article distributed under the terms of the Creative Commons Attribution License, which permits unrestricted use, distribution, and reproduction in any medium, provided the original author and source are credited.

Data Availability Statement: Data cannot be shared publicly because of sensitivity in relation to species at-risk location. The Academic Program Assistant of the Department of Biology at McMaster University, Haley Johnson (biolgrad@mcmaster.ca) will be able to aid in processing requests for data sharing, if they are for conservation and research purposes under the guidance of the Biology Department Chair, Dr. Marie Elliot (biolchr@mcmaster.ca).

RESEARCH ARTICLE

Don't worry, be happy: Habitat selection of Blanding's Turtles (*Emydoidea blandingii*) living in a reference condition in Georgian Bay

Reta Lingrui Mengo*, Patricia Chow-Fraser

Department of Biology, McMaster University, Hamilton, Ontario, Canada

* mengl13@mcmaster.ca

Abstract

Few areas within the Great Lakes basin are currently free from impact of human activities, and it is important to study these reference conditions for comparison with degraded sites in those regions. Here, we use radio telemetry to investigate habitat use, movement, and habitat selection of a population of the endangered (Federally in Canada) Blanding's turtle (Emydoidea blandingii, BLTU) inhabiting a mostly undisturbed archipelago located at the northern shore of Mnidoo gamii (Georgian Bay), Ontario over two active seasons (May to September 2021 and 2022). We found a mean home range of 16.21 ha for females (n = 7) and 15.10 ha for males (n = 7). Of the five habitat classes (Marsh, Open Water, Rock, Peatland, and Forest), females used all except Peatland during the nesting season, and both sexes used all five habitat classes throughout both active seasons in 2021 and 2022. Disproportionate habitat use was detected at the landscape scale but not at the home range scale which was consistent with the hypothesis that adult Blanding's turtles residing in relatively undisturbed sites with abundant habitat types use all habitat types according to their availability. We also observed the use of open, deep water by Blanding's Turtles as travel corridors for nesting and mating. Effective future conservation strategies should prioritize the protection and connectivity of relatively undisturbed wetlands, forests, and rock barrens in this region and use this study as a reference condition to compare BLTU habitat use and movement across disturbance gradients within Georgian Bay.

Introduction

The Blanding's turtle (*Emydoidea blandingii*, BLTU) is a North American semi-aquatic freshwater turtle species with a distribution centered around the Great Lakes provinces and states, extending north to the North Channel in Ontario, west to Cherry County Wetlands in Nebraska [1], south to the northern half of the state of Illinois [2], and east to the province of Quebec, with some smaller disjunct populations in New York, Massachusetts, Maine, and the most isolated population in Nova Scotia [3]. The current conservation status of BLTU in jurisdictions throughout its geographic range vary from Immediate Concern (Pennsylvania), Special Concern (Wisconsin, Michigan, Ohio), Imperiled or Vulnerable (Nebraska Game and

Funding: Habitat Stewardship Fund - PCF - Cocreating a conservation plan to protect critical habitat of Blanding's turtles in McGregor Bay (Georgian Bay) through indigenous, western and citizen science - Environment and Climate Change Canada - https://www.canada.ca/en/environmentclimate-change/services/environmental-funding/ programs/habitat-stewardship-species-at-risk.html - no participation from the funder New Frontiers in Research Fund - PCF - Ethno-ecosystem approach to conserving imperiled freshwater turtles in two Indigenous Georgian Bay coastal communities -Tri-agency Institutional Programs Secretariat (SSHRC, NSERC, CIHR) - https://www.sshrc-crsh. gc.ca/funding-financement/nfrf-fnfr/index-eng.aspx - no participation from the funder The funders for this study had no role in study design, data collection and analysis, decision to publish, or preparation of the manuscript.

Competing interests: The authors have declared that no competing interests exist.

Parks), Threatened (Iowa, Minnesota, Ontario, Quebec, New York, Massachusetts) or Endangered (Indiana, Illinois, South Dakota, Missouri, Maine, New Hampshire, Nova Scotia). Like many other freshwater reptiles, the greatest threats to BLTU are habitat loss and road mortality [4], both of which are difficult to mitigate because of the turtle's requirement for both terrestrial and aquatic habitats [5, 6] coupled with high site fidelity to nesting and brumation sites, even if the habitat has been modified or degraded [7, 8].

Many studies confirm the importance of a variety of aquatic and terrestrial habitats, particularly wetlands, as critical habitats for the semi-aquatic BLTU. Peatlands (fens and bogs) and marshes are important for mating, foraging, thermoregulation, and brumation; together with vernal pools in forests, these wetlands also provide refuge from predators while they move and travel during nesting (see Table 1). Yet, wetlands have been one of the most modified land-scape features in North America following European colonization; there has been a net loss of >70% of wetlands in southern Ontario [9] and a net loss of 56% of wetlands across North America [10]. The Committee on the Status of Endangered Wildlife in Canada (COSEWIC) [3] estimated that over the past three generations, 60% of the Great Lakes/St. Lawrence BLTU population has been lost due to large-scale wetland conversion for agricultural and urban development, and a further decline of over 50% of the remaining populations is projected over the next three generations based on observed trends in road mortality. Two other important habitat types are for basking (rocks, fallen logs or floating vegetation mats) and nesting (sandy beaches, lichen/moss in rock crevices, or loose substrate by roadsides, gardens, and driveways) (Table 1).

Habitat selection studies help determine patterns of resource and habitat use by animals and can help conservation efforts in determining where animals are more likely to occur [6]. This is particularly important for species at-risk that use a large variety of habitat classes such as the BLTU [6]. The extent to which BLTU populations use one habitat over another depends on several factors including availability of the habitat class on the landscape, accessibility of the habitat class to the turtle, and the importance of that habitat class to the turtle. Past studies have shown that BLTU do not generally use habitat classes at random but exhibit positive selection for wetlands and nesting habitats [11-13]. In more disturbed landscapes found throughout much of the BLTU's species range and given the large variety of habitat classes that a BLTU will normally use during a year, there is a high probability that at least some required habitat classes in these areas would become limiting and, thus, lead to disproportionate use of habitat classes within the individual's home range [6]. Human activities such as agricultural and urban development are also known to degrade wetlands [14, 15] and may lead to fragmentation of habitat patches of different quality. Therefore, in disturbed regions where a mosaic of habitat quality and types exist, BLTU may exhibit relatively high positive or negative selection for limited habitat types.

Another scenario is where BLTU populations exhibit neutral selection (neither positive nor negative) for available habitat classes because they live in primarily natural and undisturbed landscapes, or "reference conditions", characterized as baseline habitats with abundant, high-quality resources with little to no threats to the target species so that it can survive and reproduce [16]. The concept of reference conditions stem from restoration ecology and is often used to help evaluate levels of degradation in other ecosystems, set restoration targets, and evaluate success of restoration [17]. Similarly, this concept can be applied to species at-risk conservation to help evaluate levels of threats in other populations, set conservation targets, and evaluate management success [16].

The objective of this study was to determine how BLTU residing in reference conditions in the coastal zone of Georgian Bay select habitat, particularly in a landscape with many islands, given that the world's largest freshwater archipelago occurs in eastern Georgian Bay [18]. Our

Table 1. Definition of habitat classes used by the Blanding's Turtle (Emydoidea blandingii) found within our northern Georgian Bay archipelago study site.

Habitat Class	Habitat Description	Life Cycle Activities	Relevant Literature
Peatland (Fen/Bog)	Static or slow-flowing water, soft organic substrate, with emergent, floating, and/or submerged vegetation. Abundance of basking sites, e.g., hummocks, shoreline, vegetation mats, emergent logs, and rocks	• Mating • Thermoregulation • Foraging • Aestivation/ Resting • Travelling • Brumation	• COSEWIC, 2016 [3] • Markle and Chow-Fraser 2014 [13] • Joyal et al., 2001 [43] • Congdon et al. 2011 [51] • Edge et al. 2010 [6] • Seburn 2010 [46]
Marsh	 Unfrozen water, with soft organic substrate which is periodically or permanently flooded. No trees with <i>Typha spp</i>. as dominant vegetation 	Brumation Travelling Summer inactivity Thermoregulation Mating Foraging	• COSEWIC, 2016 [3] • Gillingwater and Brooks 2001 [47] • Congdon et al. 2011 [51] • Edge et al. 2010 [6] • Seburn 2010 [46]
Vernal Pools/Shallow water	Small, shallow, ephemeral wetlands in forests Transitional wetlands between larger bogs, swamps, etc.	Travelling Foraging Temporary refugia	Markle and Chow-Fraser 2014 [13] Congdon and Keinath, 2006 [5] Beaudry et al., 2009 [48]
Open Water	Open water in the littoral zone	• Travelling • Brumation (rare)	• COSEWIC, 2016 [3] • OMNR, 2017 [52]
Rock Barren	Exposed granitic rocks Rock crevices Little to no vegetation with abundant sunlight	• Nesting • Thermoregulation	• COSEWIC, 2016 [3] • Smolarz 2017 [49] • Markle and Chow-Fraser 2014 [13]
Forest	 Deciduous, mixed, and coniferous forests Refuges including leaf litter and juniper plants. Adjacent to wetlands 	Aestivation/ Resting Travelling Foraging	• COSEWIC, 2016 [3] • Joyal et al. 2001 [43] • Congdon et al. 2011 [51] Refsnider and Linck, 2012 [44]

sub-population inhabits an archipelago at the northern tip of Georgian Bay, where both the level of threats and disturbances are low. Therefore, we hypothesize that BLTU in this archipelago will have abundant high-quality habitats to support their biological needs and would not exhibit positive or negative selection of any habitat classes. We compare the results in our study to ten other published studies on BLTU habitat use and selection in a gradient of disturbed to relatively pristine study areas. Our results will add to the limited knowledge on BLTU residing in undisturbed regions of Georgian Bay and provide a basis for understanding habitat selection for BLTUs living in reference conditions throughout its geographic range.

Methods

Study site

We conducted our study in an isolated archipelago located along the northern shore of Mnidoo-gamii (Georgian Bay, The Great Lake of the Spirit, Fig 1). Georgian Bay is located at the northern range limit of the BLTU where there are still relatively abundant populations [19] and where coastal wetlands remain relatively undisturbed [20]. Georgian Bay is the eastern arm of Lake Huron with a landscape characterized by Canadian Shield bedrock, many small wetlands with shallow substrate, and thousands of islands with minimal human disturbance and low road density. Despite BLTU being consistently observed both historically and recently [19], there has been very little research on the ecology of Georgian Bay BLTUs. Management advice based on studies conducted in southern regions of BLTU range, where there are primarily fragmented wetlands, high road density, and high levels of human activities, are not appropriate for Georgian Bay. The archipelago study site is composed of approximately 500

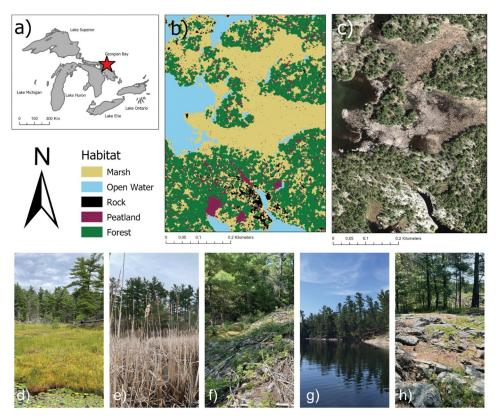


Fig 1. Location of population home range of Blanding's Turtle in the northern Georgian Bay archipelago study site. A) The Great Lakes region, B) Closeup of the study site, which is one main island, and C) satellite imagery of the study site. Ground-level photos of habitat classes showing D) peatland, E) Marsh F) mixed deciduous-coniferous forest, G) open water, and H) rock barren.

islands ranging in size from large, inhabited islands (1125 ha) to small, rocky islands (0.006 ha). The region has minimal anthropogenic disturbances, with low human density and activity, largely limited to the summer months. Cottaging activities mainly consist of recreational boating and fishing. Indigenous peoples from the surrounding First Nations practice traditional harvesting and use the land year-round for hunting and snow machining. Our study area occurred on one main island with adjacent coastal cattail marshes connected to upland forest, rock barren, and open water (Fig 1). There are three main wetlands along the coast and upland of this island: A) a *Typha* spp. dominant coastal wetland, B) a coastal wetland with isolated *Typha* spp. strands accompanied by meadow sedge *Carex* spp. vegetation and *Gramineae* spp., C) a peatland wetland containing *Sphagnum* spp. and *Nepenthes* spp. plants situated along the edges of an inland lake (depth >2m). In this study, resident wetlands are functionally defined as the wetland where a turtle spends most of its time throughout its active season [13].

Turtle tracking

We captured a total of 14 turtles during spring (May-June) of 2021 and 2022 (six and eight turtles, respectively) using baited hoop nets and hand capture. Upon capture, we determined sex using secondary morphological features (i.e., concavity of plastron, position of cloacal opening, and tail size). We weighed each individual to ensure the weight of our radio transmitters would be < 5% of their body mass. Once weight was confirmed, we attached AI-2F radio transmitters (Holohil Systems Ltd., Carp, ON, Canada, 19g; Fig 2A) to the rear marginal scutes with WaterWeld TM




Fig 2. A Blanding's Turtle. A) Shown with a VHF radio transmitter attached to its rear marginal scutes and another B) observed swimming in deeper, open water (~2m) within the archipelago. Also shown is a GPS logger attached on the left side of its rear marginal scutes.

epoxy (J-B Weld, Sulphur Springs, Texas, U.S.). We allowed the epoxy to set for 20 minutes before using a black marker to colour in the white appearance of the epoxy to lessen risks of predation. We notched the scutes of each turtle with a unique code for identification when recaptured [21]. We recorded any existing visible injuries and/or deformities and weighed each individual a second time to confirm that there were no large increases (>5% total body weight of individual) in total weight from transmitter attachment. We then released each turtle back to the location in which it was caught. We radio tracked six adult BLTUs (3 females, 3 males) between May 10th and October 1st in 2021 and 14 adult BLTUS (7 females, 7 males) between May 10th and July 30th in 2022 at a frequency of 2–3 times per week (±2). The individuals we captured in 2021 were tracked for two years. We also acquired additional data for females during nesting season in June of 2022 using GPS loggers (Fig 2B). The GPS loggers recorded location of turtles at fourhour intervals when they were above water, and the accuracy was ± three meters. GPS locations were excluded from data analysis for habitat selection and home range size and were used to determine nesting site locations as well as turtle behavior for a co-occurring project.

Determining individual home range and movement

Using our relocation data, we calculated 100% Minimum Convex Polygons (MCP) [22] which represented home ranges of each BLTU in 2021, 2022 and mean home range across both years. The MCP method is widely used to estimate reptile home range [13, 23–25] and removes arbitrary choices in the selection of a smoothing factor [26]. We chose 100% MCPs to encompass all observed BLTU habitat use in this study site, and to allow comparisons with other studies. We conducted a Wilcoxon Matched-Pairs Signed Ranks Test (R version 4.1.2, R Core Team) to determine any significant differences between years for the home range size of both male and female BLTU (Turtle ID 1 to 6 that were tracked for both years). We also compiled both 2021 and 2022 home range values for each sex and conducted a Wilcoxon signed rank test to determine if there were significant differences between sexes across both years. We used non-parametric tests for statistical analysis due to the small sample size of 14 turtles in

our study. We estimated Daily Distance Travelled (DDT) for BLTU in 2021, 2022, and mean DDT across both years from our radio telemetry data using the as.ltraj function on the adehabitatLT package in R (version 4.1.2, R Core Team). This function creates trajectories for individual turtles and creates an estimate for the mean movement per day in metres. We conducted a Matched-Pairs Signed Ranks nonparametric test given the small sample size to determine if there were significant differences for DDT values between sexes and between years. Results are considered significant if p-value <0.05.

Habitat classification

We created a highly accurate habitat map to determine the proportion of habitat classes in our study site. We identified habitat classes using open-source orthophotos from the Central Ontario Orthophotography Project (COOP) captured between April 2nd—June 1st, 2021. COOP is a leaf-off, high-resolution imagery that is orthorectified. We used a mean-shift segmentation in ArcGIS Pro 2.0 (ESRI, Redlands, California) to segment our imagery, then used the ArcGIS Pro Classification Wizard to conduct supervised, object-based image analysis with a Support Vector Machine (SVM) algorithm. We mapped five main habitat classes including rock barren formed from Canadian Shield granitic bedrock, deciduous-coniferous mixed forests, cattail-dominated coastal marshes, peatland wetlands, and open water. We used the Canadian Wetland Classification System to identify wetlands as marsh and peatland [27]. We used both ground-truth points collected during our 2021 and 2022 field seasons and from visual interpretations of our high-resolution COOP imagery. We used a minimum of 30 training samples per class to train our SVM model (90 total ground truth points, 60 total visual reference points). We then assessed the accuracy of our classification model by generating random points using an equalized stratified random sampling strategy. Each random point was further visually interpreted in COOP high-resolution imagery to identify habitat type. In total, we used 30 ground truth points and 370 randomly generated points to assess the accuracy of our classification. Our habitat classification produced a high accuracy of 92.7% with a kappa coefficient of 0.901, allowing us to move forward with analysis using the produced habitat map.

Macrohabitat selection

We investigated macrohabitat selection at two biologically relevant scales for the entire population and between sexes at the second order and third order scale. Second order is defined as selection of an individual's home range from the entire population home range [6, 28, 29]. We determined the population home range by creating a MCP around all turtle relocations; then created home range kernels for each individual using a smoothing function [26]. We then followed methods outlined in Angoh et al. [29] to simulate available home ranges by creating 20 "available habitat kernels" for each turtle (n = 14, total of 280 simulated kernels) which allowed us to calculate and compare proportion of different habitats within each turtle's kernel based on relocation data and the proportion of different habitats within simulated, randomly generated kernels. Third order habitat selection is defined as selection of an individual's location from the individual's home range [6, 28, 29]. We examined proportional use of habitat at this scale by following a similar method to Angoh et al.'s study [29] to compare the proportion of habitat types within each turtle's habitat kernel and the proportion of habitat types at each relocation point. To determine whether there was disproportionate use of habitat by BLTUs within our site, we calculated Manly's selection ratios [29–32]. Habitat selection is considered significantly positive or negative if selection ratios for habitat classes (± 95% confidence intervals; CI) do not overlap with 1. Positive selection (selection ratio $> 1, \pm CI$) indicates that the habitat class is used more than its proportional availability, while negative selection (selection ratio $< 1, \pm CI$) indicates that the habitat class is used

less than its proportional availability. Habitat classes with selection ratios (± CI) that overlap with 1 are considered to have neutral selection, indicating that the animal is using the habitat proportional to its availability in the environment [29]. We validated our findings by conducting both compositional analysis and eigen analyses of selection ratios [29, 32, 33].

Assembling metadata

We compiled 11 studies on adult BLTU habitat selection across the species' range in both Canada and the U.S. We visually assessed the types of human activities present within each study site at the time of the study using Google Earth time-series imagery (studies range between 1990 to 2023). We used a list of 50 human disturbance classes identified to affect wetland ecological function in the literature [34, 35] and assessed for the presence of each activity within each study site (Table 2). We then classified disturbance types into four disturbance classes referencing Lomnicky et al. [34] and Herlihy et al. [35] (Table 3). We associated these disturbance types with each study site and compared habitat selection across a disturbance gradient based on the number of disturbance classes present at each site. We assume that more disturbance types also result in higher number of threats to BLTU within the site, as main threats affecting BLTU originate from anthropogenic activities [4].

Ethics statement

Data collection was authorized by a McMaster University Animal Use Protocol (22-07-27), an Ontario Ministry of Natural Resources and Forestry Wildlife Scientific Collector's Authorization (#1097649), and approval from the Ontario Ministry of Natural Resources and Forestry/Ministry of Environment, Conservation, and Parks Wildlife Animal Care Committee. Permits were renewed and active throughout the span of this study.

Table 2. Type of disturbances found in ten published Blanding's Turtle (*Emydoidea blandingii*) habitat use and selection studies conducted across the species' geographic range in comparison to the current study site.

Study Location		Disturbance types
Current Study	Northern Georgian Bay, Ontario	No visible disturbances
Edge et al. (2010)	Algonquin Provincial Park, Ontario, Canada	No visible disturbances
Bury and Germano (2003)	Nebraska Sandhills, U.S.	No visible disturbances
Markle and Chow-Fraser (2014)	Eastern shore of Georgian Bay in a national park, Canada	Docks
Hawkins MSc Thesis (2016)	Chalk River Laboratories, Canada	Industrial/Urban Buildings, Roads
Ross and Anderson (1990)	Petenwell Wildlife Area, Wisconsin, U.S.	Roads, Ditches
Joyal, McCollough, & Hunter (2001)	York County, Maine, U.S.	Suburban/Residential, Roads
Refsnider and Linck (2012)	Murphy-Hanrehan Park Reserve, Minnesota, U.S.	Fields, Pasture/Hay, Suburban Residential, Golf Courses
Angoh et al. (2021)	Northern Shore of Lake Erie, Ontario, Canada	Fields, Pasture/Hay, Suburban Residential, Roads, <i>Phragmites australis</i>
Chybowski et al. (2008)	Suburban/Rural Genesee, Wisconsin, U.S.	Fields, Pasture/Hay, Lawns, Suburban Residential, Parking Lots, Roads
Hartwig and Kiviat (2005)	New York, U.S.	Fields, Suburban Residential, Golf Courses, Roads, Wetland reconstruction

Land-use information was extracted from Google Earth timeseries imagery and literature description of each study site.

https://doi.org/10.1371/journal.pone.0295067.t002

Disturbance Type	Disturbance Class
Fields	Agriculture
Pasture/hay	Agriculture
Industrial/Urban Buildings	Residential and Urban
Lawns	Residential and Urban
Suburban Residential	Residential and Urban
Golf Courses	Residential and Urban
Parking lots	Residential and Urban
Docks	Residential and Urban
Roads	Residential and Urban
Phragmites australis	Invasive Species
Ditches/Wetland Reconstruction	Hydrologic Modifications

Table 3. Anthropogenic disturbance types found across Blanding's Turtle (*Emydoidea blandingii*) species range consolidated into four disturbance classes for our study.

Disturbance classes as related to BLTU habitat use assigned according to Lomnicky et al. [34] and Herlihy et al. [35] using Google Earth timeseries imagery and literature description of each study site. Each disturbance type is associated with a disturbance class.

https://doi.org/10.1371/journal.pone.0295067.t003

Results

Over the two active seasons, we relocated the 14 turtles 516 times (3X/wk) and determined the mean population home range for males to be 15.10 ha and for females to be 16.21 ha (Table 4; Fig 3). Given the large variation among individual home range for females (4.1 ha to 42.3 ha, SD = 12.8) and males (2.6 ha to 35.3 ha, SD = 10.4) we did not detect any significant differences between sexes (p-value > 0.05). Nor did we find any significant differences between years for each sex and for both years combined (Wilcoxon Matched-Pairs Signed Ranks Test; p-value > 0.05). Similarly, the mean DDT of 53.53 m/day for females and 55.04m/day for males were not significantly different between sex nor years (p-value > 0.05). This was true with or without including turtle 002, who migrated a long distance in July that increased his DDT values compared to other individuals (Table 5).

We noted habitat use that included observations of BLTU regularly using deep, open water (> 2m depth, Fig 2B) to cross island boundaries and access resource patches during the active season. Deep water movement is especially apparent during the nesting season when three tagged female BLTUs accessed small islands adjacent to their resident wetland by crossing open water channels ($200m \pm 50m$). The females made multiple nesting attempts and successfully nested on these adjacent small islands (with unconfirmed hatchling success). Two pairs of adult BLTU were also observed mating, and four adult BLTU were observed foraging in open water along island shorelines, which confirms that BLTU can use a variety of habitats including open water to fulfill life-cycle requirements at this study site.

BLTUs spent most of their time throughout their active season within three main resident wetlands, exiting only to complete nesting forays and forage for food (wetland A, B, and C). Nine individuals used wetland A as their resident wetlands, four individuals used wetland B as their resident wetland, and one individual used wetland C. Over the two years of study, BLTU displayed site fidelity to both their overwintering sites and resident wetlands. Five turtles used Wetland A for overwintering and one used wetland C for overwintering in both 2021 and 2022. No BLTU was tracked in Wetland B during 2021, and therefore, site fidelity was unconfirmed in this wetland. For overwintering in 2022, two individuals used a beaver pond (depth >2m, dominated by submerged and floating aquatic

Table 4. Home range size of Blanding's Turtles (*Emydoidea blandingii*) calculated using 100% minimum convex polygon method for 2021 and 2022 in our northern Georgian Bay archipelago study site.

1 10		1 0 ,			
a) Female adult Blanding's turtle	es				
Turtle ID	Size (ha)				
	2021	2022			
1	34.6	14.8			
3	23.6	6.0			
5	4.1	10.5			
10		42.3			
14		4.9			
16		17.2			
17		4.1			
b) Male adult Blanding's turtles	·	·			
Turtle ID	Size (ha)				
	2021	2022			
2	12.9	35.3			
4	2.6	10.5			
6	9.6	26.1			
11		27.5			
12		14.6			
13		2.9			
15		9.0			

Home range is estimated with 100% minimum convex polygons in 2021 and 2022 for female and male Blanding's turtles living in the study site archipelago. Turtles were tracked between May 10^{th} and July 30^{th} in 2022 and between May 10^{th} and October 1^{st} in 2021.

https://doi.org/10.1371/journal.pone.0295067.t004

vegetation) located approximately 500m upland from Wetland A. Female BLTUs exhibited site fidelity to nesting locations across both years, and were observed to use rock barrens, forests, marsh, and open water during nesting season. Females did not appear to use peatlands during nesting season, but they may have returned to peatlands between nesting forays to regain moisture and were simply unobserved by research personnel due to the limitations in the frequency of observation.

BLTU (n = 14) exhibited disproportionately lower use of upland forests at the second order, landscape level (CI for selection ratios <1.0; Fig 4A). At the third order, home range scale, BLTU did not exhibit disproportionate use of any of the five habitat classes (Fig 4B). We conducted analysis based on sex and found that males (n = 7) exhibited disproportionately lower use of forests at the third order scale (Fig 5A) and disproportionately lower use of rock barrens (usage < availability) at the second order scale (Fig 5B). Females (n = 7) exhibited disproportionately lower use of rock barrens (usage < availability) at the third order scale (Fig 5C) and did not demonstrate disproportionate selection at the second order scale (Fig 5D). Compositional analyses and eigen analyses of selection ratios produced similar results for habitat selection at both scales for the entire population and when separated by sex for males and females (Compositional analyses showed non-significant selection, whereas eigenvector analysis indicated no directionality of selection for habitat types by turtles).

Metadata compiled across 11 studies showed that when sites were undisturbed, BLTU did not exhibit disproportionate selection for most habitat types, as did the current study. As sites increased in level of disturbances (increased in number of disturbance classes), there was a shift towards disproportionate (negative or positive) habitat selection (Table 6). Not all highly

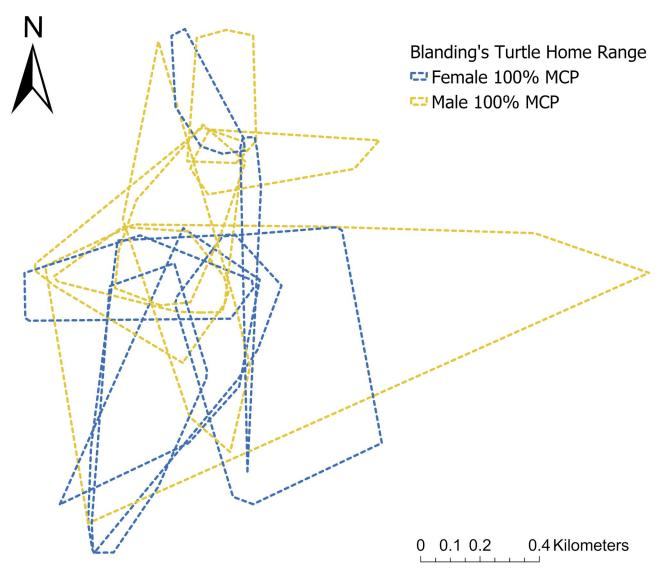


Fig 3. Map of 100% minimum convex polygon (MCP) of individual Blanding's Turtle (*Emydoidea blandingii*) home ranges in the northern Georgian Bay archipelago study site. Each polygon represents the mean home range of an individual Blanding's Turtle (n = 14) within the study area, created using 2021 and 2022 radio telemetry data.

disturbed study sites showed highly disproportionate selection across multiple habitat types, but these disturbed sites also contained very few natural habitat types and could not show positive or negative selection for habitat types that did not exist [36, 37].

Discussion

Habitat selection

The identified archipelago BLTU population showed negative selection for forest habitats at the second-order scale and neutral selection for all habitat types at the third-order scale; however, negative selection at our study site is not likely a reflection of the poor quality of forest habitats but rather their abundance relative to other habitat types in the region. The proportional use of most habitat types at the second-order scale and all habitat types at the third-

Table 5. Daily Distance Travelled (DDT) calculated for Blanding's Turtles (*Emydoidea blandingii*) in 2021 and 2022 in northern Georgian Bay archipelago study site.

zozz m northern Georgian z	ay arempenago oraay one.				
a) Female adult Blanding's t	urtles				
Turtle ID	Mean (±SE) DDT (m/day)				
	2021	2022			
1	56.7 ± 14.3	52.9 ± 17.8			
3	59.2 ± 23.3	48.4 ± 15.9			
5	36.7 ± 12.4	45.3 ± 14.1			
10		71.9 ± 27.0			
14		38.3 ± 9.5			
16		52.2 ± 8.5			
17		73.7± 39.7			
b) Male adult Blanding's tur	tles				
Turtle ID	Mean (±SE) DDT (m/day)				
	2021	2022			
2	55.8 ± 12.8	349.9 ± 254.0			
4	32.3 ± 5.6	51.8 ± 12.8			
6	60.3 ± 25.6	77.9 ± 20.0			
11		91.7 ± 31.3			
12		65.4 ± 19.5			
13		25.4 ± 6.4			
15		34 8 + 7 3			

DDT calculated for male and female Blanding's turtles living in the study site archipelago during 2021 and 2022 using the adehabitatLT R package. Turtles were tracked between May 10^{th} and July 30^{th} in 2022 and between May 10^{th} and October 1^{st} in 2021.

https://doi.org/10.1371/journal.pone.0295067.t005

order scale aligns with our hypothesis that there are multiple suitable habitat types at our site and that BLTU are not strongly selecting for a particular habitat type when there is a range of suitable habitats available and when there are no barriers (roads or hydro corridors) to prevent access. This makes sense for BLTU as they have resource requirements that can be met by a wide range of habitat types throughout their active and non-active season. When compared to a similar, relatively undisturbed study site [6], BLTU in our study site exhibit comparable habitat selection.

Establishing reference condition

We identified extensive and pristine habitat available to support all life stages and biological needs of BLTU within our study site. Currently, there are numerous basking locations in all three resident wetlands and abundant prey items that were visible during our surveys (presence of aquatic insects, Anurans, small fishes, etc.). The BLTU population appears to be healthy, evidenced by a diverse age distribution (based on radio tracked individuals and additional incidental sightings; n = 27) that includes juveniles (age 5–10), young adults (age 15–20), and mature adults (20+ years; age deduced from examination of growth rings on scutes). The presence of both adults and juveniles in a habitat suggest successful breeding and recruitment in BLTU populations [38]. All seven females within our study became gravid and nested successfully (based on approximate nesting locations from GPS loggers and assessment of gravid condition by palpation behind the hind legs). These are all positive indicators of a healthy population that suggest individuals are surviving to their physiological old age.

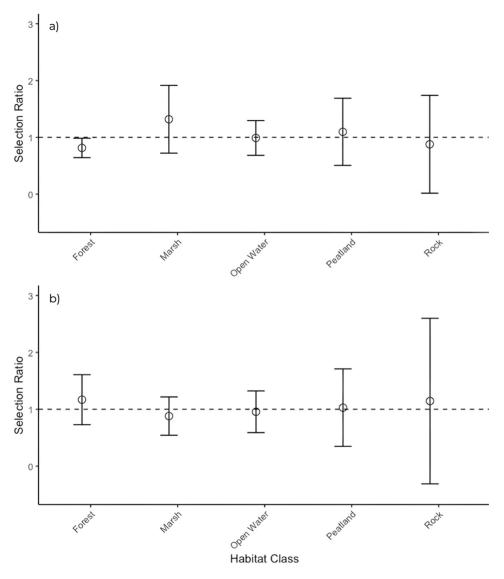
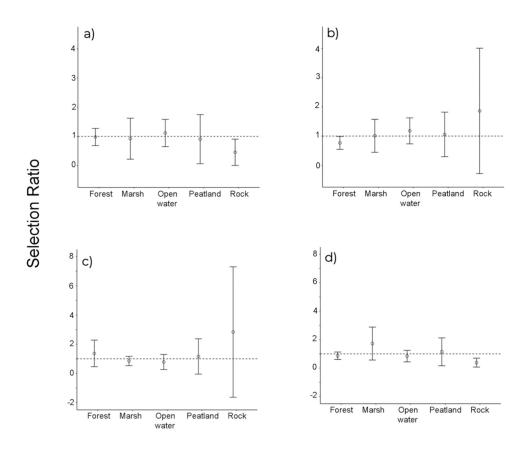


Fig 4. Manley's selection ratio (± 95% CI) of habitat selection for 14 Blanding's turtles. Habitat classes with both upper and lower confidence intervals above (positive selection) or below (negative selection) the selection ratio of 1 are considered to have significant selection. Habitat classes with selection ratios containing 1 are not showing positive nor negative selection. Habitat selection at the a) second-order, landscape scale and b) third-order, home-range scale.

Additional factors supporting the presence of a healthy population is the high capture frequency since BLTU populations are often small and fragmented [3]. During incidental surveys between early May-mid-June in 2021 and 2022, new BLTU were regularly captured, with a notable capture event of three BLTUs together. There is no major threat to the turtles we captured because threats to other BLTU populations such as habitat loss, fragmentation, and road mortality [4] do not apply to this population. There are no roads in the archipelago, and cottage density is low, with a limited amount of developed land. We are also aware that BLTU have lived in this region for at least nine decades, as local cottagers showed us the shell of an adult BLTU that had been caught in the 1950s.



Habitat Class

Fig 5. Manley's selection ratio (\pm 95% CI) of habitat selection for male and female Blanding's turtles. Habitat classes with both upper and lower confidence intervals above (positive selection) or below (negative selection) the selection ratio of 1 are considered to have significant selection. Habitat classes with selection ratios containing 1 are not showing positive nor negative selection. Habitat selection by a) male Blanding's turtles at the third-order, home-rage scale (n = 7), b) male Blanding's turtles at the second-order, landscape scale (n = 7), c) female Blanding's turtles at the third-order, home-range scale (n = 7), and d) female Blanding's turtles at the second-order, landscape scale (n = 7).

https://doi.org/10.1371/journal.pone.0295067.g005

Novel habitat use

Only a few studies have documented habitat use and selection of BLTU living in an archipelago [13, 39–41], and none have documented turtles travelling from island to island across a wide channel. BLTU are generally associated with use of shallow water (<2m) containing dense aquatic vegetation and organic substrate [3]. Previous studies also show that an increase in open water habitats decreased habitat suitability for BLTU but that open water could be used as travel corridors [42]. We observed one female crossing a 150-200m wide channel (>2m depth) to access nesting and mating resources. Nesting on isolated small islands surrounded by deeper water in this population may be a potential strategy to reduce predation risks, as mesopredators of BLTU nests (i.e., racoons, skunks, foxes) may not swim across deep water channels to access food sources, although nesting success remains unconfirmed.

Metadata comparison

A survey of ten published studies on BLTU habitat selection and use showed that two studies were conducted in an undisturbed landscape (reference conditions), while the remainder were

Table 6. Comparison of habitat selection (negative (-), positive (+), neutral selection (0)) for habitat classes used by adult Blanding's Turtles in ten published studies and the current study (Table 2).

Disturbance Class	Location	Order	F	R	M	В	T	S	P	0	A
None	Northern shore of Georgian Bay, Ontario, Canada (current study)	2 nd	-	0	0	0				0	
		3 rd	0	0	0	0				0	
None	Algonquin Provincial Park, Ontario, Canada [6]	nada [6] 2 nd - 0 0 0	0	0	0	0					
		3 rd	0		0	0	0	0	0	0	
None	Nebraska Sandhills, U.S. [12]				+				+	-	
Residential/Urban	Eastern shore of Georgian Bay in a National Park, Canada [13]	2 nd	+	+		+		+			
		3 rd	0	0	0	+		0		0	
Residential/Urban	Chalk River Laboratories	2 nd	0		+	0	0			_	
Residential, Croun	Canada [11]	3 rd	_		+	0	0			0	
Residential/Urban	Petenwell Wildlife Area, Wisconsin, U.S. [45]		_		_				+		
Hydrologic modification	Teteriver virtuality risections, ever [12]								·		
Residential/Urban	York County, Maine, U.S. [43]		0	0	0		0	+	+		
Agricultural	Murphy-Hanrehan Park Reserve, Minnesota, U.S. [44]		0	_					0	+	0
Residential/Urban	With phy-Framenan Park Reserve, Willinesota, O.S. [44]		U					+	U	+	U
	17 1 01 07 1 D 1 0 1 1	2 nd			_						
Agricultural	Northern Shore of Lake Erie, Ontario	3 rd	0		0					0	0
Residential/Urban	Canada [29]	3.4	-		0					-	-
Invasive Species											
Agricultural	Suburban/Rural Genesee, Wisconsin, U.S. [37]		+		0		+			+	
Residential/Urban											
Invasive Species											
Agricultural	New York, U.S. [36]				+			+			
Residential/Urban											
Hydrologic Modifications											

Habitat selection is compared relative to number of disturbance classes (Table 3). F = Forest, R = Rock, M = Marsh, B = Bog, T = Thicket Swamp, S = Shallow water (vernal pool), P = Permanent pools/ponds, O = Open water/lakes and A = Agriculture/open land.

https://doi.org/10.1371/journal.pone.0295067.t006

conducted in landscapes with a range of disturbance types (Table 2). Both reference sites, one in Nebraska [12] and the other in Algonquin Provincial Park [6], are located far from the coastal zone of Georgian Bay, and only the Algonquin Provincial Park study site contain comparable habitat types for BLTU to our study. The heterogeneous landscape from both the Algonquin Provincial Park study site [6] and this study include relatively natural and undisturbed habitat types, and the BLTU populations in both sites exhibited mostly neutral habitat selection. We also noticed a trend towards more positive or negative selection as sites increased in the type and number of disturbance classes, and this may be related to a general decline in the number of habitat classes available to turtles [36, 37, 43–45]. These observations support our hypothesis that adult Blanding's turtles residing in relatively undisturbed sites with abundant habitat types use all habitat types according to their availability and will, therefore, show mostly neutral habitat selection. By comparison, turtles living in a disturbed landscape are more likely to exhibit positive or negative selection to the fewer habitat classes that are available to them.

Our population in northern Georgian Bay is unique in several ways. First, this population lives on islands in an archipelago. Secondly, the archipelago is located near the northern limit of its geographic range where both landscape and climate are different from those of populations residing inland or in southern Ontario and the midwestern U.S. Despite these differences, this population exhibited the same neutral selection for marshes, bogs and open water/lake as the population living in Algonquin Park more than 130 km from the coast. These similarities in habitat selection are likely because both study sites are in reference condition. We hypothesize that turtles will only show a positive selection for wetland habitats when some

forms of human disturbances are present on the landscape (i.e., residential, urban, agricultural development). Our findings reinforce the importance of wetland for this species and emphasizes the need to include wetland restoration and protection, as well as ensuring connectivity among wetlands in all recovery plans. The BLTU is also considered an umbrella species for conservation, and by protecting this turtle species, we are also protecting many other co-occurring species-at-risk [50].

Acknowledgments

The authors would like to thank members from the McGregor Bay Association, rightsholders from the Whitefish River First Nation, all volunteers who spent numerous hours in the field with us, and fellow Chow-Fraser lab members for their support. We would like to especially give big thanks to John and Gillian Woodrooffe and their family, Peter and Donna Zajonc and their family, Alexis McGregor, Keith Nahwegahbow, Mskwoka McGregor, Stephen McGregor, Sam Jacko, and Kristen McGregor.

Author Contributions

Conceptualization: Reta Lingrui Meng, Patricia Chow-Fraser.

Data curation: Reta Lingrui Meng. **Formal analysis:** Reta Lingrui Meng.

Funding acquisition: Patricia Chow-Fraser.

Investigation: Reta Lingrui Meng.Methodology: Reta Lingrui Meng.

Project administration: Reta Lingrui Meng, Patricia Chow-Fraser.

Resources: Reta Lingrui Meng, Patricia Chow-Fraser.

Software: Reta Lingrui Meng.

Supervision: Patricia Chow-Fraser.

Validation: Reta Lingrui Meng. Visualization: Reta Lingrui Meng.

Writing – original draft: Reta Lingrui Meng.

Writing - review & editing: Reta Lingrui Meng, Patricia Chow-Fraser.

References

- Panella S, Nebraska Game and Parks Commission. Blanding's Turtle (*Emydoidea blandingii*)—Species Conservation Assessment. [Internet]. 2012 [cited 2023 Mar 30]. Available from: https://outdoornebraska.gov/wp-content/uploads/2015/09/NLP_Assessment_BlandingsTurtle.pdf
- Illinois Department of Natural Resources. Biodiversity of Illinois. [Internet]. 2020 [cited 2023 Mar 30]. Available from: https://www2.illinois.gov/dnr/education/CDIndex/BlandingsTurtle.pdf
- COSEWIC. COSEWIC Assessment and Status Report on the Blanding's Turtle Emydoidea blandingii Nova Scotia population and Great Lakes/St. Lawrence population in Canada. 2016.
- COSSARO (Committee on the Status of Species at Risk in Ontario). Ontario species at risk evaluation report for Blanding's turtle (*Emydoidea blandingii*). Assessed by COSSARO as threatened. May 2017. 16 pp. http://cossaroagency.ca/wpcontent/uploads/2018/06/Accessible_COSSAROEvaluation_ BlandingsTurtle_FINAL_13MAR2018.pdf.
- Congdon JD, Keinath DA. Blanding's turtle (*Emydoidea blandingii*): a technical conservation assessment. 2006.

- **6.** Edge CB, Steinberg BD, Brooks RJ, Litzgus JD. Habitat selection by Blanding's turtles (*Emydoidea blandingii*) in a relatively pristine landscape. Ecoscience. 2010 Mar 1; 17(1):90–9.
- Newton EJ, Herman TB. Habitat, movements, and behaviour of overwintering Blanding's turtles (Emydoidea blandingii) in Nova Scotia. Canadian Journal of Zoology. 2009 Apr; 87(4):299–309.
- 8. Standing KL, Herman TB, Morrison IP. Nesting ecology of Blanding's turtle (Emydoidea blandingii) in Nova Scotia, the northeastern limit of the species' range. Canadian Journal of Zoology. 1999 Dec 1; 77 (10):1609–14.
- Poulton D, Bell A. Navigating the Swamp: Lessons on Wetland Offsetting for Ontario. Available at SSRN 3066226. 2017 Jul 1.
- **10.** Davidson NC. How much wetland has the world lost? Long-term and recent trends in global wetland area. Marine and Freshwater Research. 2014 Sep 24; 65(10):934–41.
- Hawkins E., Demography movement patterns, and habitat selection of Blanding's turtles at Canadian Nuclear Laboratories in Chalk River, Ontario. Doctoral dissertation, Université d'Ottawa/University of Ottawa. 2016. Available from: https://ruor.uottawa.ca/bitstream/10393/35563/3/Hawkins_Emily_2016_thesis.pdf
- **12.** Bury RB, Germano DJ. Differences in habitat use by Blanding's Turtles, Emydoidea blandingii, and Painted Turtles, *Chysemys picta*, in the Nebraska Sandhills. The American Midland Naturalist. 2003 Jan; 149(1):241–4.
- 13. Markle CE, Chow-Fraser P. Habitat selection by the Blanding's turtle (Emydoidea blandingii) on a protected island in Georgian Bay, Lake Huron. Chelonian Conservation and Biology. 2014 Dec; 13(2):216–26.
- 14. Crosbie B, Chow-Fraser P. Percentage land use in the watershed determines the water and sediment quality of 22 marshes in the Great Lakes basin. Canadian Journal of Fisheries and Aquatic Sciences. 1999 Oct 1; 56(10):1781–91.
- Chow-Fraser P. Development of the Water Quality Index (WQI) to assess effects of basin-wide landuse alteration on coastal marshes of the Laurentian Great Lakes. Coastal wetlands of the Laurentian Great Lakes: health, habitat and indicators, 2006:137–85.
- **16.** Quayle JF, Ramsay LR. Conservation status as a biodiversity trend indicator: recommendations from a decade of listing species at risk in British Columbia. Conservation Biology. 2005 Aug; 19(4):1306–11.
- Stoddard JL, Larsen DP, Hawkins CP, Johnson RK, Norris RH. Setting expectations for the ecological condition of streams: the concept of reference condition. Ecological applications. 2006 Aug; 16
 (4):1267–76. https://doi.org/10.1890/1051-0761(2006)016[1267:seftec]2.0.co;2 PMID: 16937796
- Rokitnicki-Wojcik D, Wei A, Chow-Fraser P. Transferability of object-based rule sets for mapping coastal high marsh habitat among different regions in Georgian Bay, Canada. Wetlands ecology and management. 2011 Jun; 19:223–36.
- Ontario Nature. Ontario Reptile and Amphibian Atlas: a citizen science project to map the distribution of Ontario's reptiles and amphibians. Ontario Nature, Toronto.
- Cvetkovic M, Chow-Fraser P. Use of ecological indicators to assess the quality of Great Lakes coastal wetlands. Ecological Indicators. 2011 Nov 1; 11(6):1609–22.
- 21. Cagle FR. A system of marking turtles for future identification. Copeia. 1939 Sep 9; 1939(3):170–3.
- 22. Mohr CO. Table of equivalent populations of North American small mammals. The American Midland Naturalist. 1947., 37(1), pp.223–249.
- 23. Chandler HC, Stegenga BS, Stevenson DJ. Movement and space use in southern populations of Spotted Turtles (*Clemmys guttata*). Southeastern Naturalist. 2019 Nov; 18(4):602–18.
- Starking-Szymanski MD, Yoder-Nowak T, Rybarczyk G, Dawson HA. Movement and habitat use of headstarted Blanding's turtles in Michigan. The Journal of Wildlife Management. 2018 Sep; 82 (7):1516–27.
- **25.** Hamernick MG, Congdon JD, McConville DR, Lang JW. Spatial biology of Blanding's turtle (*Emydoidea blandingii*) at Weaver Dunes, Minnesota, USA. Chelonian Conservation and Biology: Celebrating 25 Years as the World's Turtle and Tortoise Journal. 2020 Jun 30; 19(1):58–66.
- Row JR, Blouin-Demers G. Kernels are not accurate estimators of home-range size for herpetofauna. Copeia. 2006 Dec 1; 2006(4):797–802.
- Warner BG, Rubec CD, editors. The Canadian wetlands classification system. Wetlands Research Centre, University of Waterloo; 1997.
- 28. Johnson D.H. The comparison of usage and availability measurements for evaluating resource preference. Ecology. 1980 61(1), pp.65–71.
- Angoh SY, Freeland J, Paterson J, Rupasinghe PA, Davy CM. Effects of invasive wetland macrophytes on habitat selection and movement by freshwater turtles. Biological Invasions. 2021 Jul; 23(7):2271– 88.

- **30.** ROCHA SB, ROUCO C, Grou CE, Ferreira VL. Population characteristics and movement of native and exotics turtles in urban area.
- Manly BF. Estimating a resource selection function with line transect sampling. Journal of Applied Mathematics and Decision Sciences. 2002; 6(4):213–28.
- Calenge C, Dufour AB. Eigenanalysis of selection ratios from animal radio-tracking data. Ecology. 2006 Sep; 87(9):2349–55. https://doi.org/10.1890/0012-9658(2006)87[2349:eosrfa]2.0.co;2 PMID: 16995635
- **33.** Aebischer NJ, Robertson PA, Kenward RE. Compositional analysis of habitat use from animal radiotracking data. Ecology. 1993 Jul; 74(5):1313–25.
- 34. Lomnicky GA, Herlihy AT, Kaufmann PR. Quantifying the extent of human disturbance activities and anthropogenic stressors in wetlands across the conterminous United States: results from the National Wetland Condition Assessment. Environmental monitoring and assessment. 2019 May; 191:1–23. https://doi.org/10.1007/s10661-019-7314-6 PMID: 31222443
- 35. Herlihy AT, Kentula ME, Magee TK, Lomnicky GA, Nahlik AM, Serenbetz G. Striving for consistency in the National Wetland Condition Assessment: developing a reference condition approach for assessing wetlands at a continental scale. Environmental Monitoring and Assessment. 2019 May; 191:1–20.
- Hartwig TS, Kiviat E. Microhabitat association of Blanding's turtles in natural and constructed wetlands in southeastern New York. The Journal of wildlife management. 2007 Apr; 71(2):576–82.
- Chybowski C, Lewis SE, Casper GS, Dees R, Horst CJ, Freund J, Vastag P. PS 54–31: Habitat selection and genetic diversity in a range-limited population of Blanding's turtles (*Emydoidea blandingii*). In The 93rd ESA Annual Meeting 2008 Aug 7.
- **38.** Browne CL, Hecnar SJ. Species loss and shifting population structure of freshwater turtles despite habitat protection. Biological Conservation. 2007 Sep 1; 138(3–4):421–9.
- **39.** Markle CE, Chow-Fraser P. An integrative approach to regional mapping of suitable habitat for the Blanding's turtle (Emydoidea blandingii) on islands in Georgian Bay, Lake Huron. Global ecology and conservation. 2016 Apr 1; 6:219–31.
- 40. Markle CE, Chow-Fraser P. Georgian Bay, Lake Huron: Freshwater turtles and their wetland habitat in a changing landscape. InBiodiversity, Conservation, and Environmental Management in the Great Lakes Basin 2017 Nov 13 (pp. 49–62). Routledge.
- **41.** Christensen RJ. The movement patterns and home range of Blanding's Turtles (*Emydoidea blandingii*) in two protected areas in Ontario, Canada. M.Sc. Thesis, McMaster University. 2013. Available from: https://macsphere.mcmaster.ca/bitstream/11375/12874/1/fulltext.pdf.
- **42.** Millar CS, Blouin-Demers G. Habitat suitability modelling for species at risk is sensitive to algorithm and scale: A case study of Blanding's turtle, Emydoidea blandingii, in Ontario, Canada. Journal for Nature Conservation. 2012 Jan 1; 20(1):18–29.
- Joyal LA, McCollough M, Hunter ML Jr. Landscape ecology approaches to wetland species conservation: a case study of two turtle species in southern Maine. Conservation biology. 2001 Dec 14; 15

 (6):1755–62.
- **44.** Refsnider JM, Linck MH. Habitat use and movement patterns of Blanding's turtles (*Emydoidea Blandingii*) in Minnesota, USA: a landscape approach to species conservation. Herpetological Conservation and Biology. 2012 Sep 1; 7(2):185–95.
- **45.** Ross DA, Anderson RK. Habitat use, movements, and nesting of *Emydoidea blandingi* in central Wisconsin. Journal of Herpetology. 1990 Mar 1:6–12.
- **46.** Seburn DC. Blanding's Turtle, *Emydoidea blandingii*, Habitat Use During Hibernation in Eastern Ontario. The Canadian Field-Naturalist. 2010 Oct; 124(3).
- Gillingwater SD, Brooks RJ. A selective herpetofaunal survey, inventory and biological research study
 of Rondeau Provincial Park. Report to the International Fund for Animal Welfare and Endangered Species Recovery Fund (World Wildlife Fund). 2001.
- **48.** Beaudry F, deMaynadier PG, Hunter ML. Seasonally Dynamic Habitat Use by Spotted (*Clemmys guttata*) and Blanding's Turtles (*Emydoidea blandingii*) in Maine. Journal of Herpetology. 2009 Dec 1; 43 (4):636–645.
- 49. Smolarz A. Thermal and hydrological conditions of reptile species-at-risk habitat along eastern Georgian bay during critical life stages. M.Sc. Thesis, McMaster University. 2017. Available from: https://macsphere.mcmaster.ca/bitstream/11375/22256/2/Smolarz_Alanna_G_201709_MSc.pdf
- Lambeck RJ. Focal Species: A Multi-Species Umbrella for Nature Conservation: Especies Focales: Una Sombrilla Multiespecífica para Conservar la Naturaleza. Conservation biology. 1997 Aug 12; 11 (4):849–56.
- Congdon JD, Kinney OM, Nagle RD. Spatial ecology and core-area protection of Blanding's Turtle (Emydoidea blandingii). Canadian Journal of Zoology. 2011 Nov; 89(11):1098–106.

52. Ontario Ministry of Natural Resources (OMNR). Blanding's Turtle General Habitat Description [Internet]. Toronto (ON): Ontario Ministry of Natural Resources: 2017 [cited 2023 April 19]. 7 p. Available from: https://files.ontario.ca/mecp-blandings-turtle-general-habitat-description-en-2021-04-20.pdf